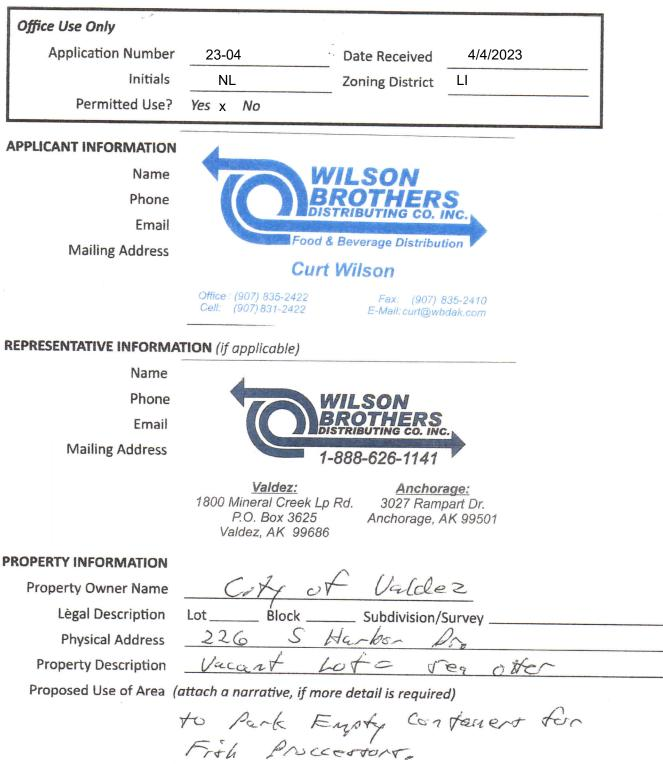


CITY OF VALDEZ TEMPORARY LAND USE PERMIT APPLICATION

All fields are required. If not applicable, please mark with N/A or dash.



Total Use Area Dimensions	62,500 JOFT = 1.44 Acre	
Term Requested	Go asthe start May 1et	
Parking Area Dimensions	62,500 59 FT.	

TEMPORARY BUILDINGS/STRUCTURES (if applicable)

Detail the number of temporary buildings, and the dimensions, type, and use for each.

NIA

ORGANIZATION TYPE

🗌 Individual	Corporation
Sole Proprietorship	Non Profit
Partnership	Other (please

Profit

Other (please explain)

Aulin

ADDITIONAL MATERIALS REQUIRED (the following must be submitted when applying for a TLUP)

Site Plan (including lot boundaries, use area boundaries, parking dimensions, and proposed temporary buildings)

Certificate of Liability Insurance (may be submitted following approval, but is required prior to permit issuance)

State of Alaska Business License (and any applicable professional licenses)

City of Valdez Business Registration

APPLICANT SIGNATURE

_ DATE _ 4-4-23 free

(Your signature above certifies that you are the official representative of this business and that all information included on this form is accurate.)

ADDITIONAL INFORMATION

Forms may be emailed to planningdept@valdezak.gov or dropped off at the Planning Window in City Hall. For a fillable PDF form, visitvaldezak.gov/275/City-Forms

To submit via mail, send to the following address: **Planning Department City of Valdez** PO Box 307 Valdez, AK 99686

QUESTIONS?

Call the City of Valdez Planning Department at 907-834-3401 or email planningdept@valdezak.gov.

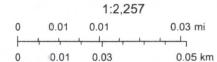
226 S Harbor Drive



1/24/2022, 4:31:22 PM

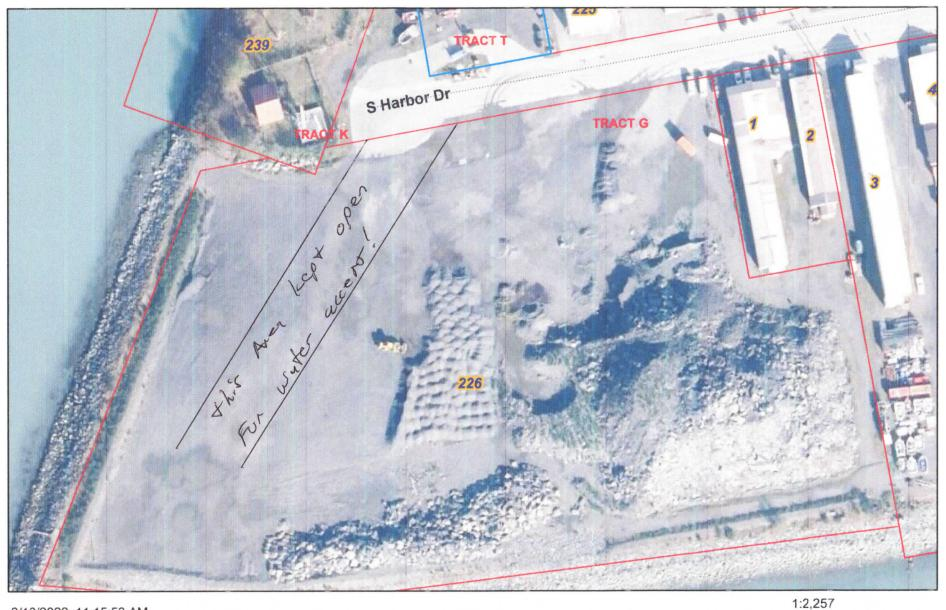
COVparcels

Valdez City Limits




Source: Esri, Maxar, GeoEye, Earthstar Geographics, CNES/Airbus DS,

226 S Harbor Drive



2/10/2022, 11:15:53 AM

COVparcels



Source: Esri, Maxar, GeoEye, Earthstar Geographics, CNES/Airbus DS,